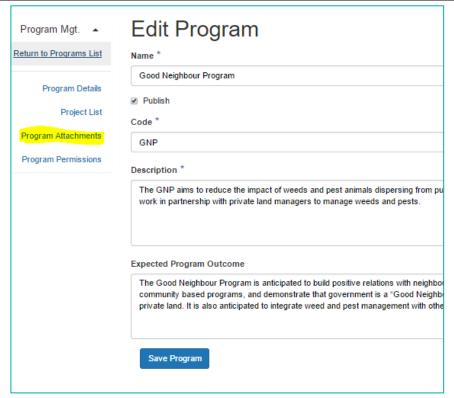
## Spatial Temporal Activity Recorder (STAR)

### How to find find the Good Neighbour Program (GNP) Guide

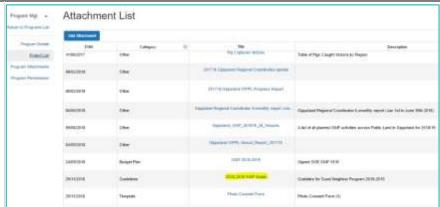
#### **Finding the GNP Guide** The guide provides an overview of ★ STAR Map Programs Projects Structures the GNP Program and identifies what is required to be included in PROGRAMLIST the Spatial Temporal Activity Recorder (STAR) for the Good **Program List** Neighbour Program. Add Program To find the guide in STAR: Name (F) System Test - Please Ignore. System Test - Please Ignore Select the 'Programs' tab in STAR Good Neighbour Program WPPL\_2015/16\_2016/17 Weeds and Pests on Public Land (WPPL) program Select GNP - Good Neighbour FFR - GIPPS - Invasive Plants Forest, Fire & Regions (Gippsland) Invasive Plant Management Program Program RS-Gramps-weeds Regional Services (Grampians) weed management FFR-Hume-Invasive Species Forest, Fire and Regions (Hume) - Invasive Species FFR-Gippsland-Invasive animals Forest, Fire & Regions (Gippsland) Invasive Animal Management STAR general info. User Guide and STAR Training Documents 'How To's' PWMP\_2016\_2020 Peri-urban Weed Management Partnerships RBR1718 FFR-BSW-Invasives Forest, Fire and Regions (BSW) - Invasive Species

### How to find find the Good Neighbour Program (GNP) Guide

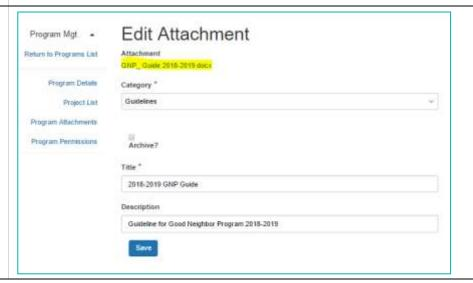
Select 'Program Attachments' from the Quick menu of the left of the screen



The GNP guide is one of the attachments in the list. Click on '2018-2019 GNP Guide'



To download the guide, click on the attachment link 'GNP\_Guide 2018 – 2019.docx'





### How to find find the Good Neighbour Program (GNP)

# Good Neighbour Program Guide

Policy, Governance, Projects, Roles



© The State of Victoria Department of Environment, Land, Water and Planning 2019



This work is licensed under a Creative Commons Attribution 4.0 International licence. You are free to re-use the work under that licence, on the condition that you credit the State of Victoria as

author. The licence does not apply to any images, photographs or branding, including the Victorian Coat of Arms, the Victorian Government logo and the Department of Environment, Land, Water and Planning (DELWP) logo. To view a copy of this licence, visit http://creativecommons.org/licenses/by/4.0/

#### Disclaimer

This publication may be of assistance to you, but the State of Victoria and its employees do not guarantee that the publication is without flaw of any kind or is wholly appropriate for your particular purposes and therefore disclaims all liability for any error, loss or other consequence which may arise from you relying on any information in this publication.

#### Accessibility

If you would like to receive this publication in an alternative format, please telephone the DELWP Customer Service Centre on 136186, email <a href="mailto:customer.service@delwp.vic.gov.au">customer.service@delwp.vic.gov.au</a> or via the National Relay Service on 133 677 <a href="mailto:www.relayservice.com.au">www.relayservice.com.au</a>. This document is also available on the internet at <a href="mailto:www.delwp.vic.gov.au">www.delwp.vic.gov.au</a>.